DBW Commission Field Tour August 9, 2016

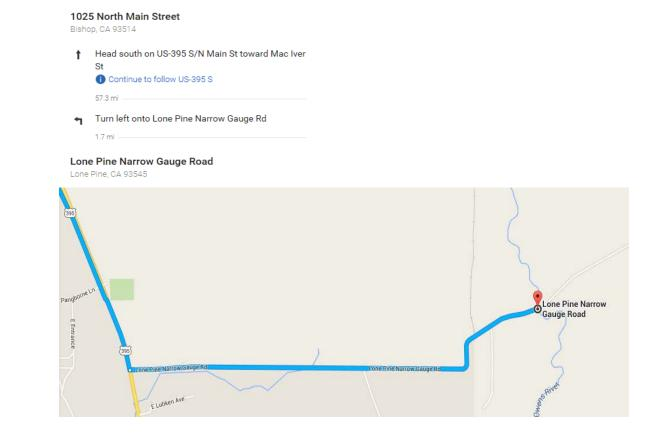
Starting Point: Best Western Hotel (Parking lot / Hotel Lobby) 1025 N Main Street, Bishop, CA 95314

9:00 am Drive to Lower Owens River Paddle Trail (driving time: 1 hour)



Arrive at Lone Pine Narrow Gauge Road (<u>See below:</u> Intersection of Lone Pine/Narrow Gauge Road & Owens River)

10:00 a.m. Briefing by Inyo County representatives regarding the Trail **11:00 a.m.** Depart Lone Pine back to Bishop, Ca.



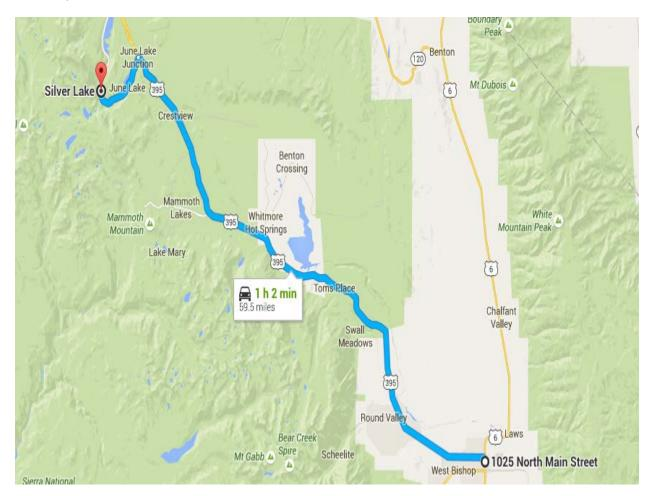
Noon - 1:00 pm LUNCH on your own

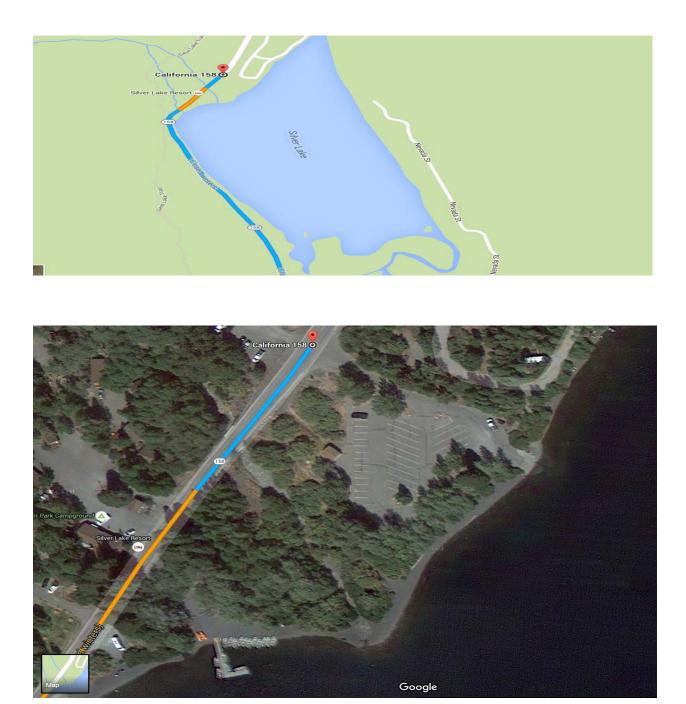
<u>Meeting point</u> for Departure to Silver Lake Best Western Hotel (Parking lot / Hotel Lobby) 1025 N Main Street, Bishop, CA 95314

1:00 pm Depart Bishop to Silver Lake site visit



2:15 pm Arrive at Silver Lake Boat Launch Facility, Located at the North end of the lake – This site is on the agenda for DBW Commission Meeting, Wednesday, August 10, 2016. Parking is shown in the satellite picture below.





3:00 pm Depart Silver Lake to June Lake (approx. 15 min transit time)

Silver Lake Resort

482 ft

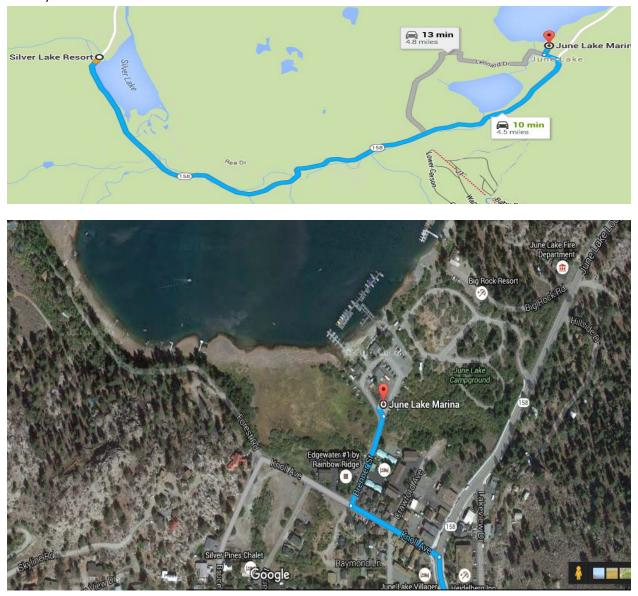
6957 California 158, June Lake, CA 93529

- Head southwest on CA-158 S toward Dream Mountain Dr
 Parts of this road may be closed at certain times or days
 4.3 mi
- ← Turn left onto Knoll Ave
- ➡ Turn right at the 2nd cross street onto Brenner St 410 ft
- Turn left to stay on Brenner St
 Destination will be on the right
 39 ft

June Lake Marina

125 Brenner Street, June Lake, CA 93529

3:15 pm Arrive at June Lake Mobi Mat Water Access (Information only to see how the mat works for access)



3:30 pm Depart June Lake to Convict Lake (Meet at Boat Ramp)

June Lake Marina

- Head southeast on Brenner St
- 39 ft ______ → Turn right to stay on Brenner St 410 ft
- Turn left onto Knoll Ave
 482 ft
- Turn left onto CA-158 N
- Turn right onto US-395 S
- Turn right onto Convict Lake Rd
 2.1 mi
- Continue onto Convict Creek

0.6 mi

na Peak 🛎	Reversed Peak 🛎	June Lake Junction			1. 34
diff	June Lake Marina	39	5		
	Nº Sale		Crestview		
Broke S. S.			(395)		
	San Joaquin Mountain				Benton Crossing
	and the second		- 1 I I	24.5 miles	Clossing
Volcanic Ridge West	A				
			203 Mammoth		1/
11 1 6	and the second	Mammoth	Lakes	203 395	Whitmore North
as and the		Mammoth Mountain	Old Mammoth	(335)	Hot Springs
18	grant man			1 Contraction of the second	
11 - 27	1. 4. 51	1 - C.	Lake Mary		
Sec. A			the self	Convict Lake	395

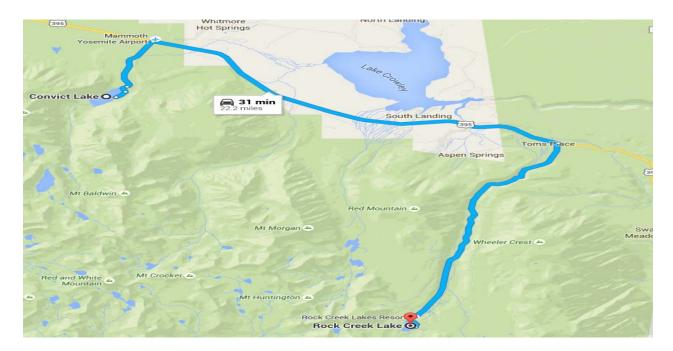
4:00 pm Arrive at Convict Lake Boat Launch Facility on east side of the lake **4:45 pm** Depart Convict Lake to Rock Creek Lake Boat Launch Facility by Group Camp Site.

Convict Lake

- Head southeast toward Convict Lake Trail
- 0.3 mi
 Continue onto Convict Creek
- 0.3 mi
- Continue onto Convict Lake Rd
 2.1 mi
- Turn right onto US-395 S 10.4 mi
- Turn right onto Rock Creek Rd
 8.6 mi
- ▲ Turn left

0.2 mi

1 Rock Creek Road Bishop, CA 93514





5:15 pm Arrive Rock Creek Lake 5:45 pm Depart Rock Creek Lake back to Bishop, Ca.



1 Rock Creek Road Bishop, CA 93514

- Head northeast toward Rock Creek Rd
 0.2 mi
- ➡ Turn right onto Rock Creek Rd 8.6 mi
- Turn right onto US-395 S
 Destination will be on the right
 23.4 mi

1025 North Main Street Bishop, CA 93514

Arrive 6:30 p.m. / 6:45 p.m.